

# MARINE POLLUTION SURVEILLANCE REPORT






Analysis Provided by: The National Oceanic and  
Atmospheric Administration/National Environmental  
Satellite, Data and Information Service (NOAA/NESDIS)

REPORT DATE: JULY 5, 2011  
REPORT TIME: 1855Z (1355 CDT)  
ANALYST: SHEFFLER

DATA SOURCE: MODIS TERRA  
MODE: MULTI-SPECTRAL  
RESOLUTION: 250 METER  
IMAGE DATE/TIME: 7/5/2011 1649Z (7/5/11 1149 CDT)

## Legend

-  Possible Oil
-  False-Positives (not oil)
-  Destroyed Taylor Platform :  
[ 28°56'9" N / 88°58'12" W ]

## REMARKS:

Suspected oil is seen in sunglint in this MODIS image stretching southeastward today from the site of the Destroyed Taylor platform. A natural oil seep can also be seen just to the northeast of the Destroyed Taylor.

